


Long-Term Impact of Exploitative Logging on Forest Watershed Hydrology in the Missouri Ozarks

Marc R. Owen, Shoukat Ahmed, Sierra N. Casagrand, and Robert T. Pavlowsky
Ozarks Environmental and Water Resources Institute (OEWRI)
Department of Geography, Geology, and Planning
Missouri State University



Background

- It is well known that stream channels adjust to human-induced landscape disturbance by expanding to accommodate increases in runoff.
- Headwater stream channels in the Ozarks show signs of instability as bank erosion, incision, and bed aggradation are common even in watersheds that are mostly forested.
- This study explores the idea that stream channels are adjusting to the reduction in shortleaf pines in the region contributing to increased runoff in the winter and early spring (Photo 1).
- Shortleaf pines intercept 3x more rainfall than bare deciduous tree and runoff is slowed by decreasing throughfall and stem flow rates (Figure 1).
- Implications are that climate change could exacerbate instability as the number of high intense rainfall events is increasing in southeast Missouri (Figure 2).



Photo 1. Example of pines intercepting light snowfall in winter

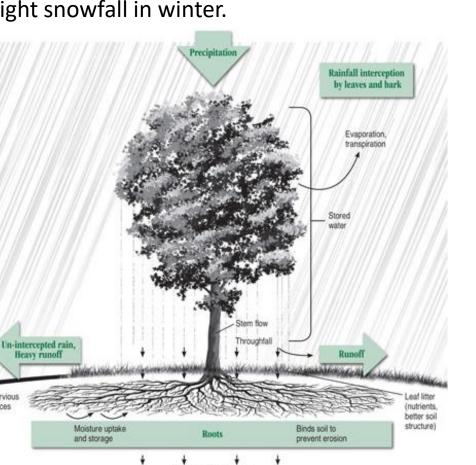


Figure 1. The role of trees in hydrology (https://treecanopybmp.org)

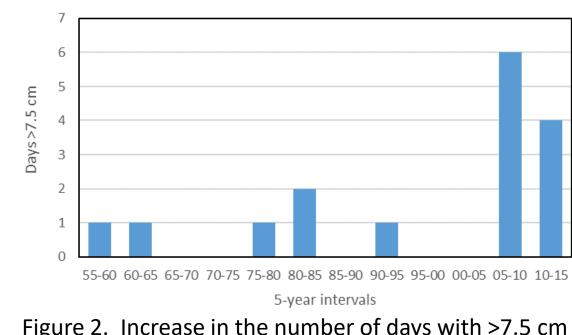


Figure 2. Increase in the number of days with >7.5 cm of rainfall in 24 hours from 1955-2015 in southeast, Missouri.

Historical logging reduced native shortleaf pine

The Missouri Lumber and Mining Company operated the mill at Grandin, Missouri between 1887-1909 averaging 60 million board feet of lumber per year (Photo 5).





Photo 5. Missouri Lumber and Mining Company mill at Grandin Missouri. (from Western Historical Manuscripts Collection—University of Missouri)

 During peak production, roughly 70 acres of trees were cut daily to feed the operation and logs were transported to the mill on tram railways (Photo 6).



Photo 6. (above) Tram railways were used to move saw logs across the Current River to the mill at Grandin. (from Western Historical Manuscripts Collection—University of Missouri)

Photo 7. (left) Missouri Lumber and Mining Company advertisement for "Beaverdam Soft Pine" (from http://beautifulozarks.com/lumbering-in-the-irish-wilderness)

 Shortleaf pine was once the dominant tree species in local forests that was targeted by commercial logging and today only 10% of the pre-settlement pine forest remains (Photo 7 and Figure 4).



Figure 4. Map showing the native distribution of shortleaf pin in southeast Missouri in the 1820s. (from https://oakfirescience.com)

Pines lowered modeled bankfull flood in early spring

- A model were developed to test how the increase in pines within the watershed could influence runoff during a bankfull event during leaf-off conditions (Figure 8).
- A series of storms from March 27th-30th, 2018 produced 12.5 cm of rainfall and a near-bankfull flood used in the simulation.
- Model was calibrated to field data with runoff and peak discharge within 10% of observed (Figure 9).
- Two pre-settlement scenarios were tested:
 1) with 3x greater pine cover than today by sub-watershed; and 2) 100% pine cover.
- Scenario 1 Modern runoff depth, peak discharge, and cross-sectional stream power increased 7-17% compared to presettlement #1 (Figure 9 and Table 1).
- Scenario 2 Modern runoff depth, peak discharge, and cross-sectional stream power increased 25-37% compared to presettlement #2.

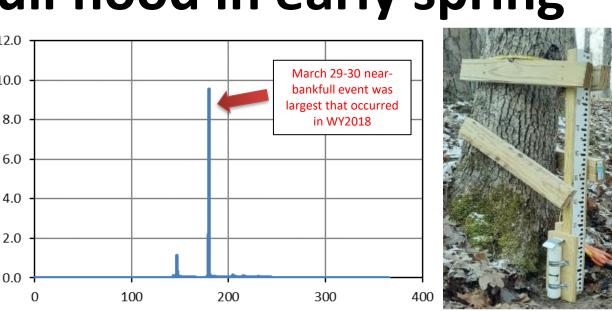


Figure 8. Annual hydrograph for WY2018 showing only two significant flood events over the year. Photo shows an example of gaging station installed in sub-basins within the watershod

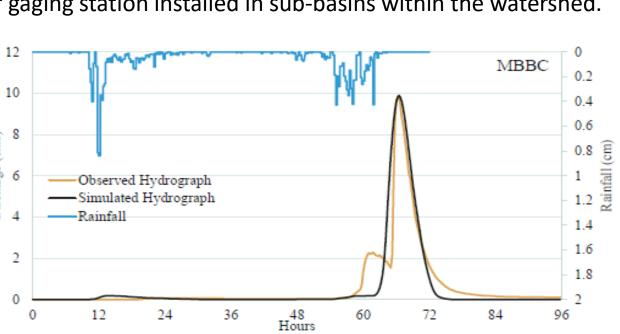


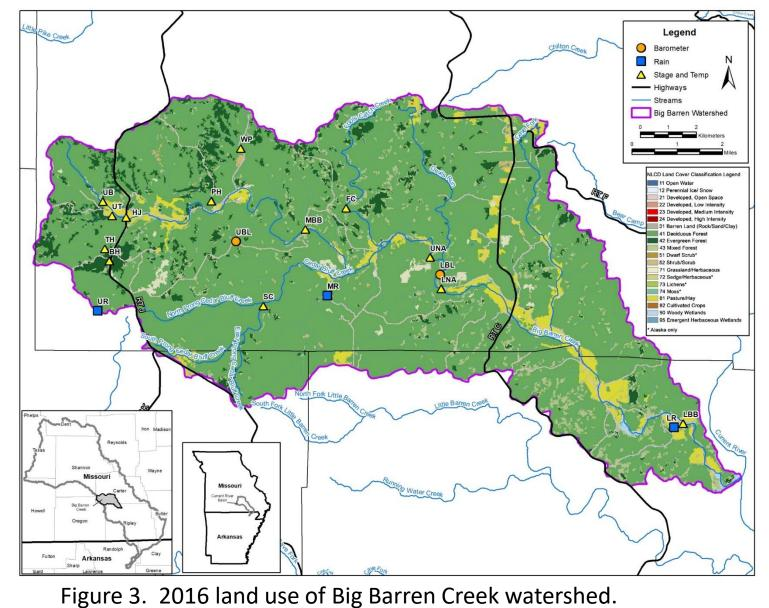
Figure 9. Simulated and observed hydrograph and rainfall.

Table 1. Comparison of present conditions compared to two presettlement scenarios.

Scenario	Runoff Depth (mm)	Peak Q (m³/s)	Cross- Sectional Stream Powe (W/m)
Present	4.1	9.34	421.5
Pre-settlement #1 3x increase in pine	3.5	8.70	392.6
Pre-Settlement #2 100% Pine	3.0	7.46	329.9

Big Barren Creek in southeast, Missouri

- Big Barren Creek (191 km²) is a tributary of the Current River in southeast Missouri (Figure 3).
- The watershed is located in the Salem Plateau physiographic subdivision of the Ozarks Highlands, which is underlain by flat, Paleozoic age sedimentary rock.
- The watershed is in a karst region where caves, sinkholes, and losing streams are common.
- Land cover within the watershed is about 92% forested, with around 78% being National Forest lands. Most of the remainder is pasture and hay, along with small areas of developed open space.
- Forest composition is 83% deciduous (oak, hickory) and 17% evergreen (shortleaf pine, red cedar) tree species (Photos 2, 3, and 4).





growing along the bed.

Channel width more than doubled in 200 years

Changes in channel width over the last 200 years was assessed by comparing measurements from 1821 General Land Office (GLO) survey notes to modern channel width using LiDAR and field-based measurements at 38 sites throughout the watershed (Figures 5 and 6).

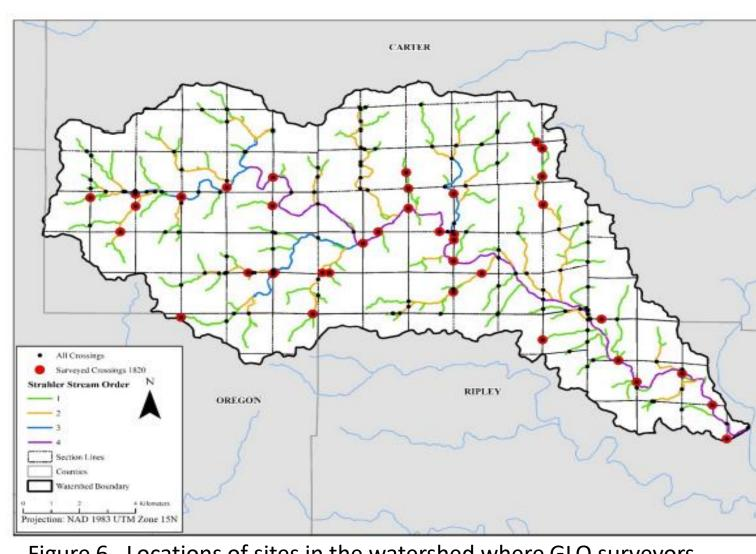

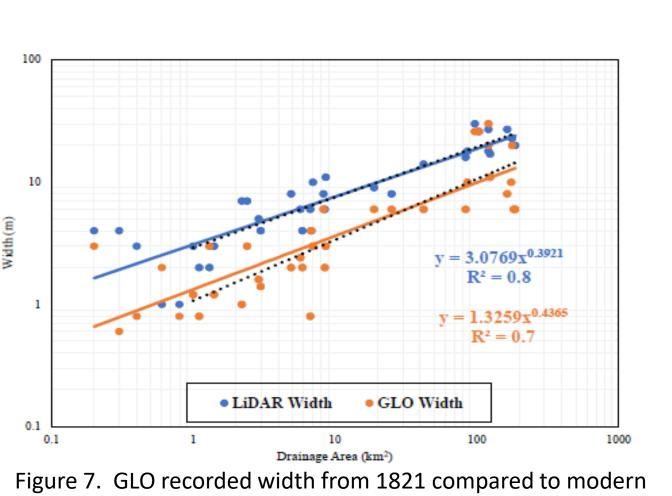


Figure 6. Locations of sites in the watershed where GLO surveyors recorded channel width in field notes in 1821.

Not all width changes occurred immediately after the timber boom period with nearly 50% of the GLO sites analyzed have increased in width since 2007 identified in modern aerial photographs.



- Overall, modern widths were on average 2.6 times larger than in 1821 (Figure 7).
- The largest increase was in 2nd order streams averaging 3.4-fold increase.



LiDAR derived width

Channels went from multi-threaded to single-thread form

 The transition from a pine dominated forest to an oak dominated forest may be a key contributor to post-settlement stream disturbance where channels have transitioned from being shallow and multithreaded to U-shaped and single-threaded aided by channelization (Figure 10).

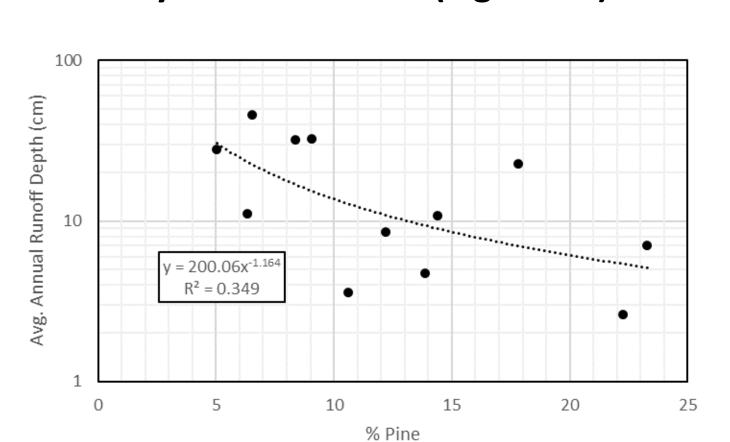


Figure 11. Average annual runoff depth vs. % pine within the watershed from water years 2016-2020 at Big Barren Creek.

Results of this study suggest that watersheds in the Ozarks with more shortleaf pines may be more resistant to increased flooding from high intensity rainfall events in the winter-early spring due to climate change (Figure 12).

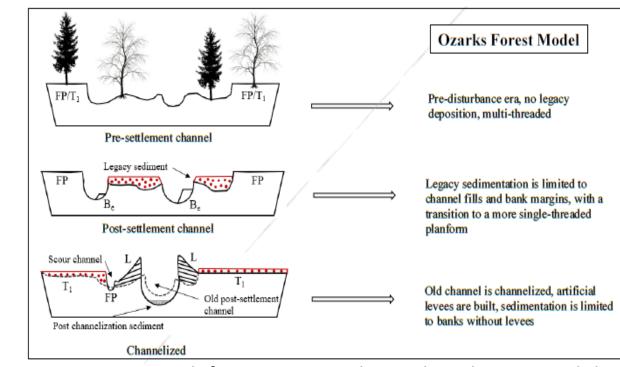


Figure 10. Ozark forest stream channel evolution mode showing the pre-settlement, multi-threaded channel transition to a single threaded channel today (Reminga 2019).

 Annual average runoff depth (cm) from water year 2016-2020 decreases with increased percentage of evergreen forest (pine and cedar) in the watershed (Figure 11).

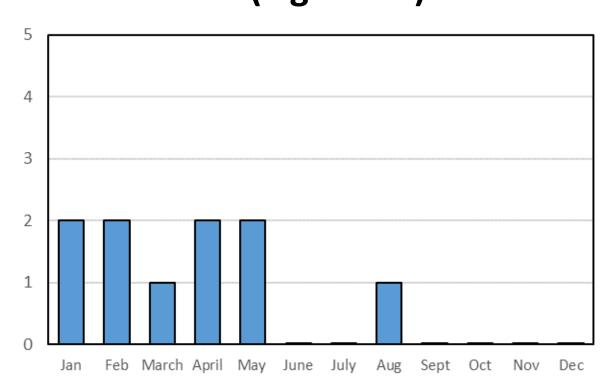


Figure 12. Number of significant flood events in Big Barren Creek from water year 2016-2021.